
## NORTH DAKOTA STRATIGRAPHIC COLUMN

AGE MILLIONS OF YEARS BEFORE PRESENT	HEN	SYSTEM			SEQUENCE	ROCK UNIT		
	ERATHEM	SERIES		GROUP		FORMATION	MEMBER	
0.01 -				Holocene			OAHE	RIVERDALE PICK CITY AGGIE BROWN
0.01			QUATERNART	Pleistocene	TEJAS	COLEHARBOR	WEST CENTRAL EAST SNOW SCHOOL DAHLEN HORSESHOE VALLEY CHURCH MEDICINE HILL CANDO	MALLARD ISLAND FERN RED RIVER VALLE SHERACK POPLAR RIVER BRENNA FALCONER HUD HVLE RED LAKE FALLS S FERRY ST. HLAIRE MARCOUX
2.6 —			SNE	Pliocene			(Unnamed Unit)	
5.3 —			NEOGENE	Miocene			ARIKAREE	
23.0 -		TERTIARY		Oligocene		WHITE RIVER	BRULE	
33.9 -	OIC						CHADRON	SOUTH HEART CHALKY BUTTES
55.8 —	CENOZOIC			Eocene		~~~~~	GOLDEN VALLEY	CAMELS BUTTE BEAR DEN
			PALEOGENE	Paleocene		FORT UNION	SENTINEL BUTTE	
							BULLION CREEK	
							SLOPE	
							CANNONBALL	
							LUDLOW	
65.5		CRETACEOUS		Upper	ZUNI	MONTANA	HELL CREEK	BREIEN
							FOX HILLS	COLGATE ≷ LINTON BULLHEAD TIMBER LAKE TRAIL CITY
							PIERRE	ODANAH
								DEGREY
99.6 –								GREGORY
								PEMBINA
								GAMMON
	7.5					COLORADO	NIOBRARA	
	DIC						CARLILE	
	DZC						GREENHORN	
	MESOZOIC						BELLE FOURCHE	
	IM						MOWRY	
							NEWCASTLE	
				Lower		DAKOTA	SKULL CREEK	
							INYAN KARA	
45.5								
45.5-							SWIFT	
.45.5-			J	URASSIC			SWIFT	BOWES
45.5-			JI	URASSIC				BOWES FIREMOON TAMPICO
45.5-			J	URASSIC				FIREMOON



# INTERLAKE SUMMARY

# **DRILL STEM TESTS AND PRODUCTION MAPPING**

Prepared by Travis Stolldorf

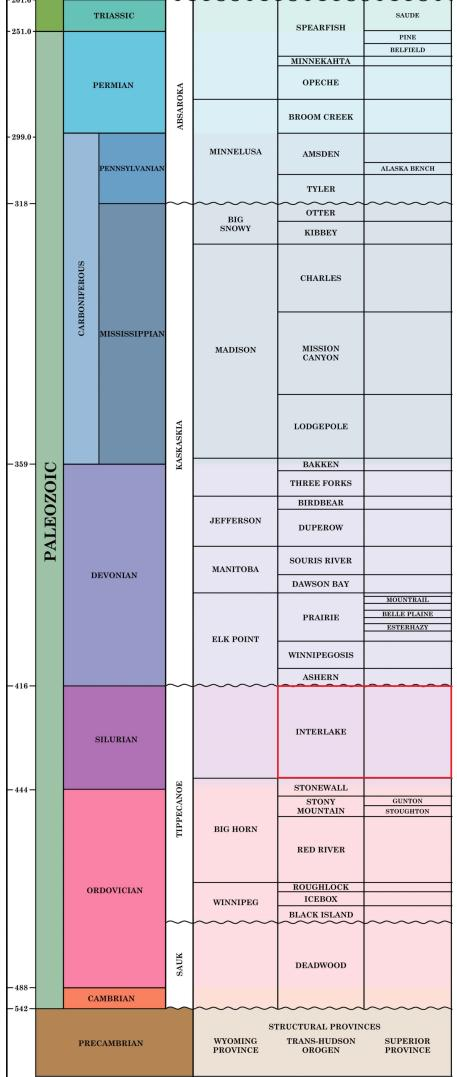
In order to better facilitate petroleum exploration and development in the Williston Basin, the North Dakota Geological Survey (NDGS) has published a series of production-related maps and corresponding data sets. These maps sets include production and drill stem test (DST) results with an accompanying spreadsheet for easy data extraction. The primary goal of this project is to create a database showing the distribution of hydrocarbons within each productive unit.

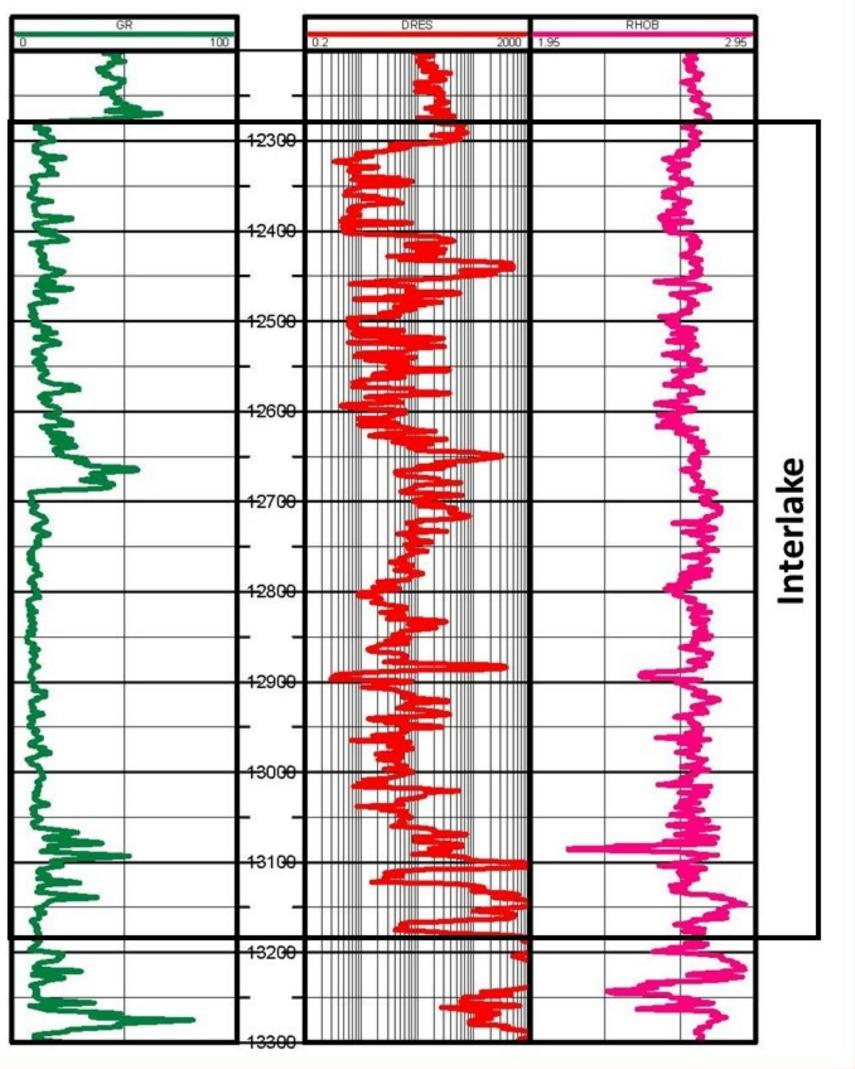
Prior to this project, over 55% of the DST results in the state did not have an associated geologic interval. The NDGS utilized a series of filters in Petra and Excel to unite formation tops with DST results. Now over 95% of DST results are associated with a geologic interval. After removing failed (misrun) DSTs, the remaining DST results were then separated into three groups. The first group (Positive DSTa) contains wells that have recovered oil or gas (in either the drill pipe or the sampler), or those that list oil or gas as the primary component of the fluid/gas mixture (e.g. 10' mud cut oil) in the description. Secondly, Positive DSTb wells display results for oil or gas as the secondary component of the fluid/gas mixture (e.g. 50' gas cut mud). Although Positive DSTb wells do show signs of hydrocarbons, the hydrocarbon signal is considered weaker than those in the Positive DSTa group. Lastly, the Negative DST results have no indication of hydrocarbons. Detailed information for each DST (time-pressure data, interval depths, fluid and gas recovery information) can be accessed through the well file database maintained by the North Dakota Industrial Commission (NDIC) Oil and Gas Division.

Production for each well was determined using the NDIC's Production Pools and associated monthly production totals. The production pools utilized are shown on the Production Map for each interval. Cumulative production for each well was calculated through September 2019.

This project is a summary of the Interlake Formation's production and drill stem test results. Map sets include a production map, cumulative production map and DST results in North Dakota's portion of the Williston Basin. The Interlake Formation is highlighted by the red box on the North Dakota Stratigraphic Column on the left. A representative log of the Interlake Formation is shown below along with a map showing the well's approximate location.

ZABOLOTNY 1-3-4A API: 33007002210000 T144N R98W S3





#### References

Murphy, E.C., Nordeng, S.H., Juenker, B.J., and Hoganson, J.W., 2009, North Dakota Stratigraphic Column, North Dakota Geological Survey, MS-91, 1p.

North Dakota Industrial Commission, Department of Mineral Resources, Oil and Gas Statistics, retrieved October 2019, https://www.dmr.nd.gov/oilgas/

## NORTH DAKOTA LOCATION MAP

