


## MAP DATA

Pine Salt structure picked on the uppermost occurrence of salt within Pine evaporite sequence.

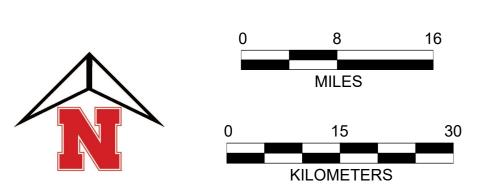
## WELL SYMBOLS



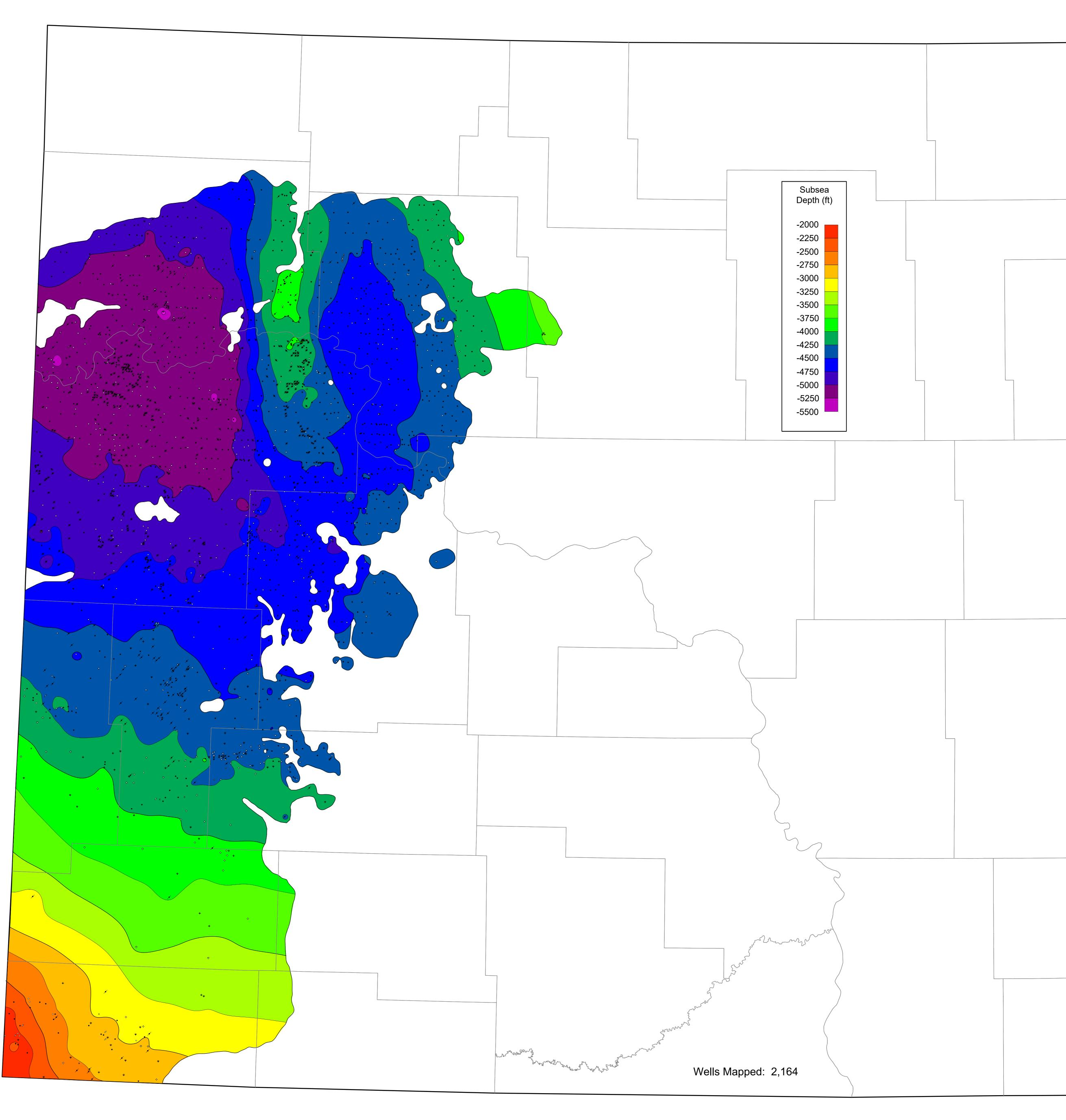
Dry Hole, With Show of Gas Dry Hole, With Show of Oil & Gas Dry Hole, With Show of Oil Dry Hole Gas Well Injection Well Junked Oil & Gas Well Oil Well Other (Observation, Service, Disposal) Plugged & Abandoned Gas Well Plugged And Abandoned Oil and Gas Well Plugged & Abandoned Oil Well Plugged Gas Well Plugged Oil Well Shut-in Oil and Gas Temporarily Abandoned

## MAP PROJECTION

North Dakota North 3301 North American Datum 1927 (NAD27) **XY IN US FEET** Blue Marble Projection Details Datum: North American Datum 1927 (NAD27) Ellipsoid: Clarke 1866 Projection: Lambert Conformal Conic (2-Parallel) Central Meridian: -100.5000000 False Easting: 2000000.00 US Survey Feet (usft) False Northing: 0.00 US Survey Feet (usft) Latitude Of Origin: 47.0000000 Standard Parallel1: 47.4333333 Standard Parallel2: 48.7333333 Scale Factor At Origin: 1 EPSG: 32020



Subsea Contour Interval: 250 ft



## **Pine Salt Structure SSTVD** Williston Basin, North Dakota