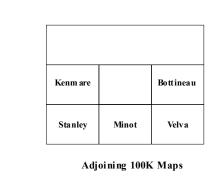



# Inyan Kara Sandstone Isopach Map







#### Jeffrey W. Bader Travis D. Stolldorf

2018

Significant volumes (> 1-million barrels/day) of co-produced water are generated daily during production operations for oil and gas in North Dakota. Most produced water is brine (saltwater), with very high concentrations of total dissolved solids. Produced water has historically been considered a waste in the oil and gas industry. Subsurface injection is the industry-preferred alternative for produced water disposal. Because produced water is brine, produced water disposal wells are referred to as salt water disposal wells (SWD wells).

#### THE DAKOTA GROUP

INTRODUCTION

Geology of the area is the major factor in determining if injection is a viable option for produced water disposal. The Williston Basin of North Dakota has an ideal sequence of geologic units (Dakota Group) present at an optimal depth for produced water disposal. The lower Cretaceous Dakota Group consists of four formations in descending order (see Cross-Sections A-A' and B-B'):

- Mowry Formation marine shale
- Newcastle Formation marginal marine sandstone
  Skull Creek Formation marine shale
- Inyan Kara Formation marginal marine and non-marine sandstone and shale

Overlying the Dakota Group are several thousand feet of Cretaceous marine deposits including the Pierre Formation, a very thick, impermeable shale. The Jurassic Swift Formation uncomformably underlies the Dakota Group and consists of marginal marine shale with interbedded limestone. The Dakota Group is approximately 570 ft (175 m) thick at depths of approximately 2,650-3,220 ft (810-980 m) in the center of the Mohall 100K Sheet.

These Cretaceous and Jurassic units provide a complete succession of rocks for produced water injection. Of specific importance is the Inyan Kara Formation, which consists of sandstones and shales deposited in incised valleys along the coastline of the Cretaceous Western Interior Seaway. These valleys were cut by north-northwesterly flowing rivers that drained into the seaway from highlands in southern North Dakota, Minnesota, and Canada. The valleys formed as the Cretaceous seaway regressed from North Dakota twice over a period of approximately 10 million years. The seaway transgressed back into the area forming estuaries, and sands were deposited in the valleys as sea-level rose, again in two transgressive events. Eventually the sea completely flooded all of North Dakota and the overlying marine units were deposited.

Inyan Kara sandstones deposited in these valleys are thick, porous (20-30% porosity), and permeable (Darcy level) enough to accept the injected water and the lateral continuity of the units allows for injected water to move into the formation (see Cross-Sections A-A' and B-B'), especially along valley trends. Although some lateral continuity is important, these units must have good seals above to protect shallow aquifers. The overlying Cretaceous shales provide such a seal and, along with the underlying Swift Formation, allow for excellent confining layers that will vertically contain injected brines within the Inyan Kara. The Inyan Kara is present only in the subsurface of the Williston Basin in North Dakota extending across most of the state. The formation ranges in thickness from approximately 230-440 ft (70-135 m) in the Mohall 100K.

#### ISOPACH OF INYAN KARA FORMATION SANDSTONES

This map presents thickness contours (isopachs) of interpreted injectable sandstone bodies present within the Inyan Kara Formation in the Mohall 100K. The map and associated cross-sections were prepared in order to identify favorable areas where the potential for encountering sandstone bodies for injection of produced water is greater. Geographical features such as roads and cities are also presented to better aid in well placement. The map and cross-sections were prepared using wireline logs (gamma ray and resistivity) from 834 wells across the Mohall 100K that were available for interpretation and assessment of sandstone thicknesses and lateral continuity. Valley trends (yellows), oriented to the northwest, can be identified on the map. In between these valleys in the interfluve areas (darker brown), sandstones are thinner, much less continuous, and have lower porosity and permeability than incised valley sandstones. Therefore, interfluve sandstones are less desirable for injection of produced water. Reservoir quality ranges using physical data (e.g., thickness, grain size) from each well are presented. Historic SWD well injection/pressure data from active and inactive SWD wells are also

#### INYAN KARA SANDSTONE - ISOPACH INTERVALS (feet)



## CONTROL WELL TYPES/RESERVOIR QUALITY

- Well/Sandstone > 100 ft < 5% very fine sand to silt, and/or laterally continuous
- Well/Sandstone 50-100 ft, 5-10% very fine sand to silt, and/or laterally continuous
- Well/Sandstone 5-50 ft, 10-20% very fine sand to silt, and/or laterally discontinuous

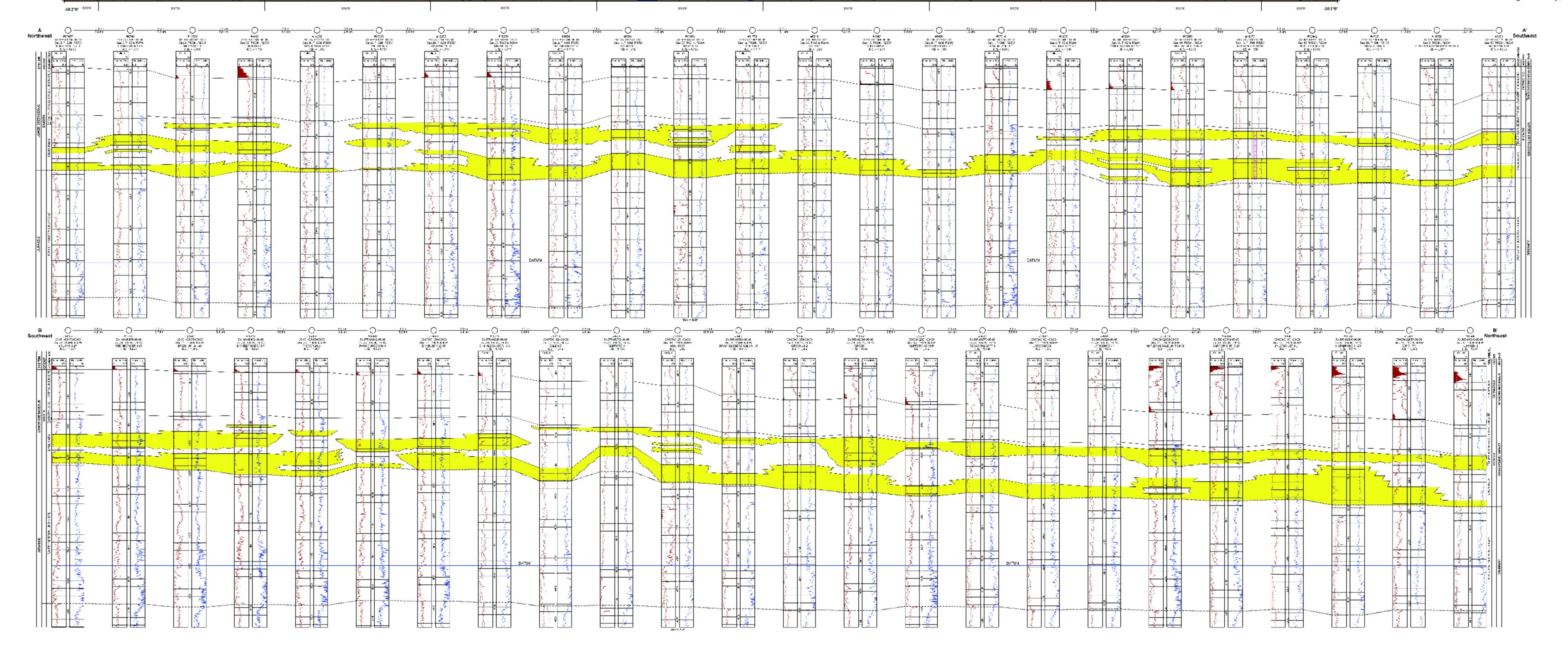
### AVERAGE MONTHLY INJECTION

- (barrels/one pound per square inch)
- Active SWD Well: > 150 bbls/psi

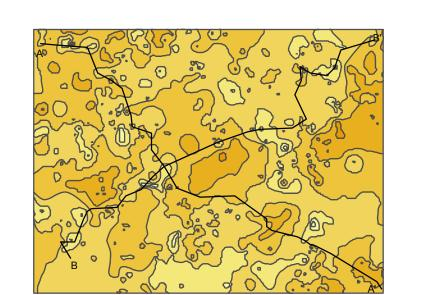
  Active SWD Well: 50-150 bbls/psi
- Active SWD Well: < 50 bbls/psi
  Inactive SWD Well: > 150 bbls/psi
- ▲ Inactive SWD Well: 50-150 bbls/psi▲ Inactive SWD Well: < 50 bbls/psi</li>

Control points are included with contour lines and cross-sections to assist the user in evaluating general trends of potentially injectable sandstone bodies. Please note, lateral variability of sandstones can be very great with thickness changes of hundreds of feet in less than 1/2 mile. Therefore, this map should be used only to verify areas of greater sandstone thickness/trends rather than absolute values, especially away from control points. Wireline logs in the area should be accessed and evaluated prior to making final decisions.

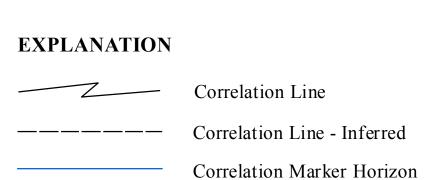
Note: Text modified from Bader, J.W. and Nesheim T.O., 2016, Inyan Kara Sandstone Isopach Map, Parshall 100K Sheet, North Dakota: North Dakota Geological Survey, Geologic Investigation No. 194.



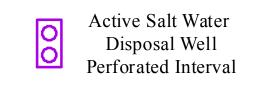
## CROSS-SECTIONS



Cross-Section Vertical Scale: .75 inches = 200 feet



Unconformity
Sandstone Body





Standard Parallel 48°30'0"N

Stream - Intermittent

Map Scale 1:100,000

1 2 3 4

Miles

North American 1983 Datum Central Meridian 101°30'0"W

Federal Highway

Paved Road